Summary of FireRock Ridge Easements, Walls and Common Areas

- FireRock Ridge (FRR) contains 5 landscape and wall easements (slides 3-5)
 - All easement maintenance is the responsibility of the HOA (see note on slide 2 plus the FRR Declaration Section VI)
 - The easements reside on member property thus maintenance coordination between the HOA and lot owners is strongly advised
- FRR contains 4 walls that are the responsibility of the HOA (slides 6-11)
 - Walls 1 through 3 are within FRR easements
 - Walls 1 through 3 must be maintained by the HOA due to zoning requirements that were established during the creation of FRR
 - Wall # 4 has no zoning requirements and can be either maintained, replaced or removed
- FRR contains 2 Common Areas (slides 4-5)
 - 4.94 acres on Tombstone Ave (zoned Open Space)
 - 2.06 acres on E Saguaro Blvd (zoned Industrial)

FOUNTAIN HILLS, ARIZONA FINAL PLAT NO. 415

BEING A RESUBDIVISION OF A PORTION OF BUSINESS PARK FOUNTAIN HILLS.


ARIZONA FINAL PLAT NO. 414 AS RECORDED IN BOOK 287, PAGE 22;

BUSINESS PARK REPLAT FOUNTAIN MILLS, ARIZONA FINAL PLAT NO. 414 AS RECORDED IN BOOK 343, PAGE 29; FOUNTAIN MILLS, ARIZONA FINAL PLAT NO. 412-A AS RECORDED IN BOOK 158, PAGE 20:

LEGAL DESCRIPTION

A RESUBJUST OF A PORTON OF BUSINESS PARK FOUNTAIN HILLS, ARIONA, FINAL PLAT HO. 414 AS RECORDED IN BOOK 287, PAGE 228 SUSINESS PARK REPLAT FOUNTAIN HILLS, ARIONA, FIANT, DATA FOR TO BUSINESS PARK REPLAT FOUNTAIN HILLS, ARIONA, FIANT, DATA FOR TO DATA AS RECORDED IN BOOK 158, PAGE 20, AND A SUBJUSISTON OF A SAUT RIVER BASE AND MERIDIAN, MARICOPA COUNTY, ARISONA, MORE FOLLY DESCRIEDE AS FOLLOWS:

AND A SUBDIVISION OF A PORTION OF SECTION 27, T. 3N., R. 6E., Q. & S.R.B. & M., MARICOPA COUNTY, ARIZONA



the up

Establishes that the HOA is responsible for maintaining the common areas.

CONVEYANCE AND DEDICATION

ENGNA ALL REN BY THESE PERSENTS: that MCD Properties, Inc. a Delewers Corporation, and G. Willem Lateon and Janean Lateon (Constrain Will actions Final Plats No. 415, portion of Section 27 Township 3 North, Range 6 Batt of the Gila and Sait River Base and Wills Aritons Final Plat No. 415, and Mereby declares that the said plat set forch the location and given dimensions of the lots and strete constituting the same, and batt set. Bits and strete constituting the same, and batt set.

IN WITNESS MCO PROPERTIES, IRC., as partial owner, has hereunto caused its name to be signed and the same to be attested by the signature of Phillip Ordway.

NCO PROPERTIES, INC. Date: 12-14-92

IN WITNESS WHEREOF I hereunto set my hand and official seal.

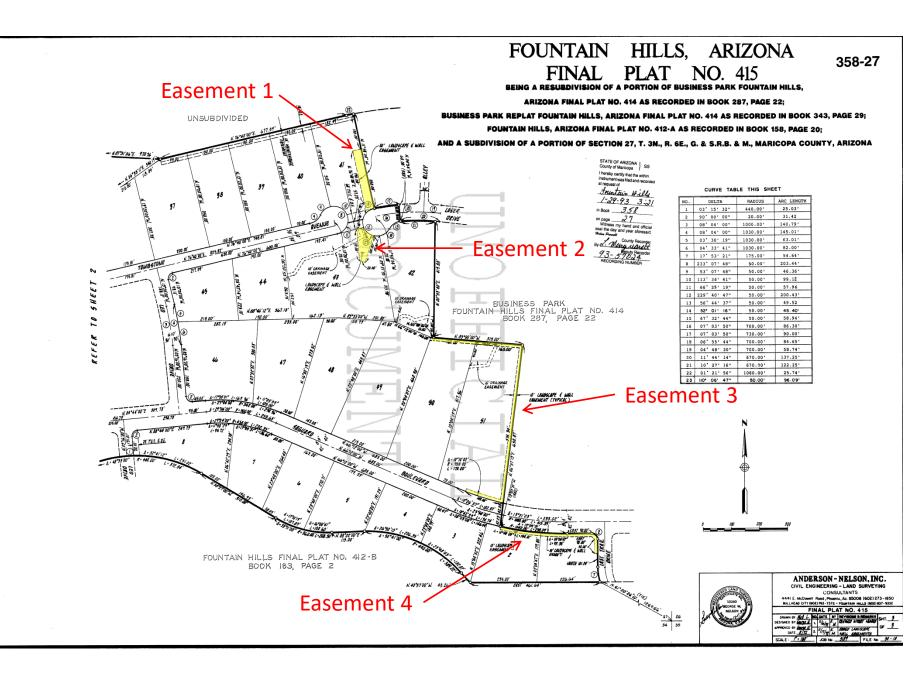


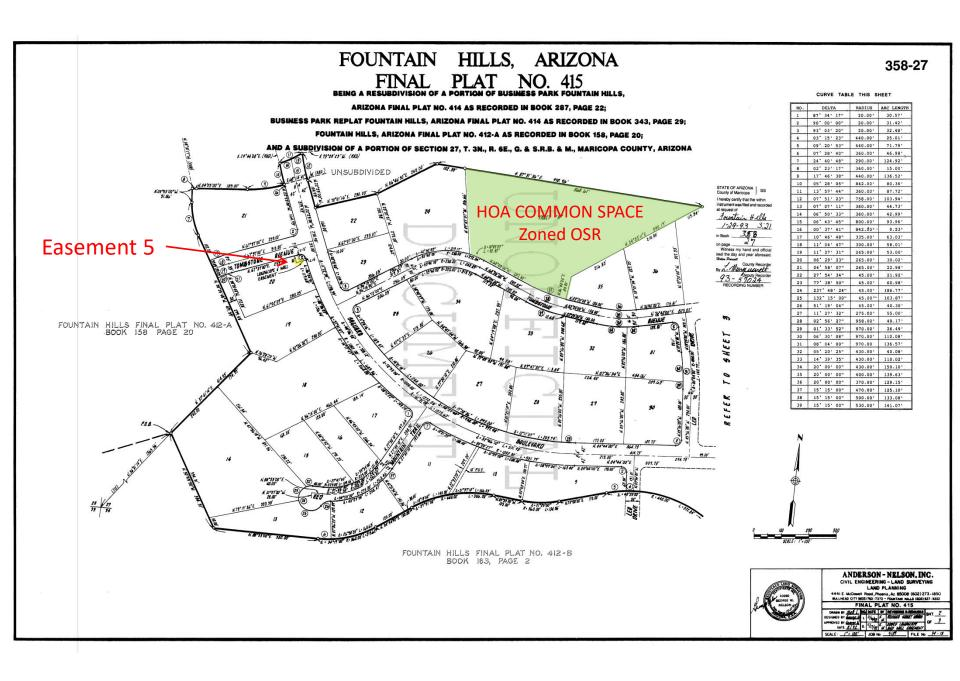
CONSULTANTS

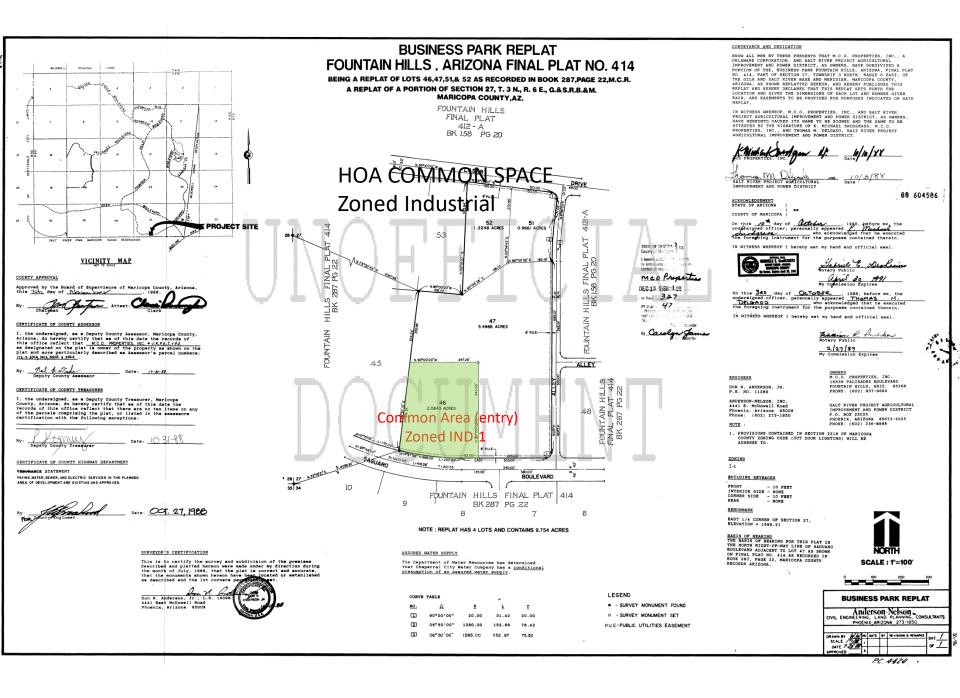
JOB NO. ______.

SCALE: NA.

or 3







Wall #1 - per FH zoning, requires maintaining or replacement. Cannot be removed.

-

00

Wall #2 - per FH zoning, requires maintaining or replacement. Cannot be removed.



Wall #1 (required)

















Wall #2 (required)



Wall #4 - per FH zoning, does not require maintaining. Can be removed.

6* W.

Wall #3 - Per FH zoning, requires maintaining or replacement. Cannot be removed.

Wall #3 (required)









Wall #4 (not required)







